
Travel Plan

St Mary's CE School, Kirkby Lonsdale



St. Mary's

Church of England Primary School Kirkby Lonsdale

School information

Basic information

Opening hours

Student school hours 08:40 - 15:20

Breakfast club opening hours 7:30/7:45 - 18:00

Extended school visiting time

Number of staff 42

Site crossing points 0 crossings

Site crossing patrol No

Joint access QES School Opposite

Travel and planning

Bus routes

https://www.visitlakedistrict.com/explore/travel/buses-to-and-through-kirkbylonsdale-p1220251 https://www.stagecoachbus.com/routes/cumbria-and-north-lancashire/567/kirkbylonsdale-kendal/xnao567.i

Bus stop procedure Local buses and School buses drop off in bus bay and local bus stop.

Catchment area Rainbow Parish

Expansion plans None

Engineering measures

none

Other travel information

Rules relating to school travel

Notes about travel in the area

Cycle routes

Facilities and parking

Covered stand

0

Sheffield stand

Cycle racks 10 Spaces

Other cycle parking

Scooter parking 10 Spaces

Access to car park

Helmet lockers

Student storage lockers

Staff storage lockers 0

Staff shower facilities

Number of entrances 3 entrances

Local speed limit

Motorcycle parking

Staff parking 16

Staff car share parking

Disabled parking 1 spaces

Visitor parking Drop off and short stay

Coach parking Yes

Edubase data

Address Kendal Road Kirkby Lonsdale Carnforth LA6 2DN Phase of education Primary

School type Voluntary Aided School

Gender Mixed

Age range 3 - 11

Number of pupils 242 **DfE Number** 909/3367

URN 112323

Status Open

Increase number of scooter spaces

DescriptionPlanned datePurchase scooter/bike park stand to enable children to have a safe locationJan 2021to store bikes and scooters.Jan 2021

Closed date March 2021

Provide drop of zone for pupil drop off

DescriptionPlanned dateReconfigure road markings to promote car flow in roads near schoolSept 2020

Closed date March 2021

Promote Safer Road use through engagement with Council

Description Liaise with local councilors and facilitate community engagement.

> Closed date Dec 2021 Planned date 01/10/2016

Planned date

July 2021

Issues



Road Safety

Description Parking by parents on local pavements Actions Provide Signs to alert parents to park safely

Urrent

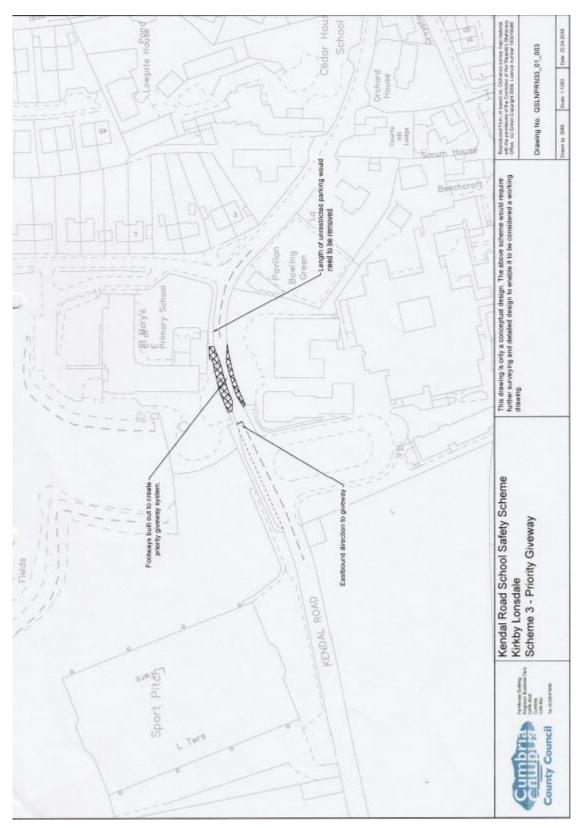
Parking Around School Environs

Description Ongoing congestion in Kendal Road Actions Liaise with local Council and public about planned changes **Identified date** Jan 2019

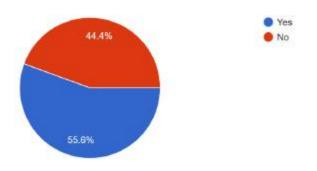
Closed date March 2019

Identified date Dec 2020

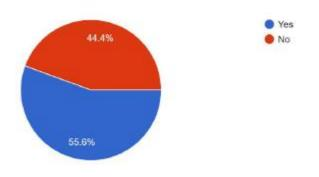




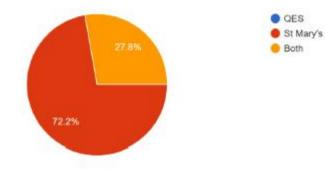
Do you think this plan will contribute to improve safety concerns raised on Kendal Road? 18 responses



Do you agree with the proposed alterations? 18 responses



Do you have children at QES or St Mary's School 18 responses



Issue	Our Story	Dates	Participants	Completed
Anti-idling campaign	Whole school promotion posters and newsletter and adjustment to school road	Sept 2020	240 Pupils and families	
Air Quality Day	Whole school promotion posters and newsletter and adjustment to school road	Sept 2020	240 Pupils and families	
Local community involvement	Liaison with community on proposed alterations to roads	May 2021	240 Pupils and families	
Bikeability Training	Annual promotion of scheme with Year 6	Sept	30 Pupils	
School travel webpage	Introduce page on school website to promote school travel information	May 2021	240 Pupils	